Waldo Intercounty Drain

Hearing of Necessity



Larkin Township Hall June 17, 2019 10:00 A.M.





Background information on drain

- Drainage district review
- Engineering review
- Recommendations and estimate of cost for improvements



Drain Background

- Existing Drain
 - 20 miles of open drain
 - Includes:
 - Main Branch
 - Branches No. 1 through No. 7
 - Bennett Drain, Ott Drain, Beckman Drain
 - 130 existing crossings
 - Watershed area of 26,672 acres



Drain Background

- Previous Projects
 - •Waldo Drain Established in 1905
 - •Ott Drain Established in 1913
 - Beckman Drain Established in 1914
 - Waldo Drain Petition Project in 1917
 - Waldo Drain Petition Project in 1974



Drain Background

- March 16, 2018 Petition filed with Midland County Drain Commissioner
- May 17, 2018 Hearing of Practicability
 - Determined to move forward with preliminary engineering study
 - Testimony of Poor Drainage and Flooding



- What is a drainage district?
 - Lands that contribute storm water to the drain
 - Lands special assessed for improvements
 - Drainage district includes:
 - County and township government
 - Bay County: Beaver Twp, Williams Twp, Kawkawlin Twp
 - Midland County County: Larkin Twp, Midland Twp, Mills Twp, City of Midland
 - Landowners (Approximately 2,200 parcels)
 - Bay County 1156 Parcels
 - Midland County 1011 Parcels

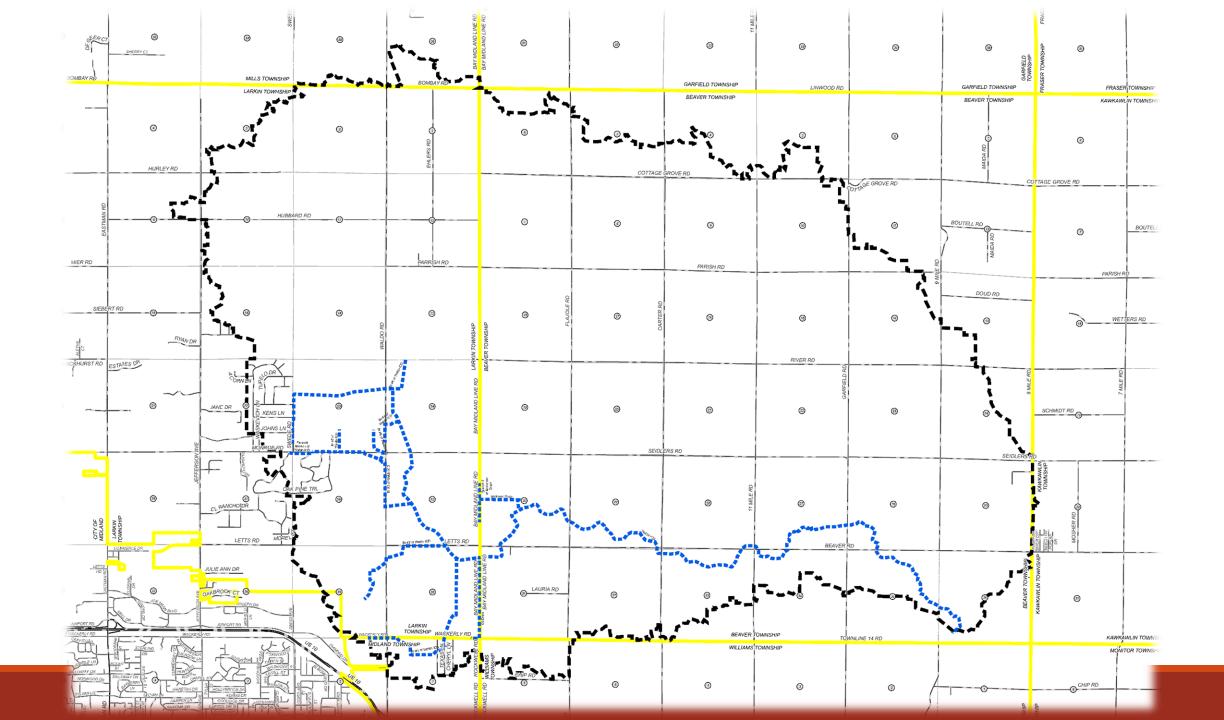


- How is drainage district determined?
 - Identify lands that drain towards the county drain
 - Directly or indirectly connected to drain
 - Based on surface water flow
 - Reviewed existing maps and aerial photos
 - Reviewed available contour maps
 - •Field reviewed district boundary



- Drainage district map shows revised boundary
 - Added lands that currently utilize the Waldo Drain, but were not previously in the Drainage District
 - Removed lands that don't currently utilize the Waldo Drain, but were in the Drainage District
- A Day of Review of District Boundary will be held to finalize changes.





- Drainage District------26,672 acres
 - Bay County-----17,105 acres
 - Bay County Parcel Count-----1156
 - Midland County-----9,567 acres
 - Midland County Parcel Count-----1011



Notification

If you received a notice of this meeting, your property is currently in the Drainage District or proposed to be added to the Drainage District



Engineering

Survey and inspection of drain

 Hydrologic and hydraulic analysis - flow capacity and culvert sizing

Development of proposed improvements

Estimate of cost



Survey and Inspection of Drain

- Surveyed approximately 20 miles of drain
 Drain elevations at 500 ft. intervals
 - Drain cross sections at 1,000 ft. intervals
 - •Topographic features within 50 ft. of drain
- Identified the following items
 - Levels of sedimentation
 - Areas of erosion
 - Log jams and obstructions
 - Crossings that are inadequate




Survey Results

- Waldo Drain Main Branch
 - Approximately 11.5 Miles in Length
 - Total fall in Main Branch is 84 Ft
 - Average Grade 0.14%
 - 0.5' to 3' of sediment in drain
 - Heavy Sedimentation in areas
 - Areas of standing water
 - Areas of brush and vegetation obstructions




Main Branch near point beginning





Main Branch Downstream of Garfield Rd





Main Branch Downstream of Garfield Rd





Main Branch Downstream of Garfield Rd






Main Branch downstream of 11 Mile Road





Main Branch near 11 Mile Road






11 Mile Road Crossing



Main Branch downstream of Carter Road






Main Branch upstream of Carter Road





Main Branch upstream of Carter Road






Main Branch at downstream end of Beaver Road





Main Branch downstream of Flajole Road





Main Branch upstream of Flajole Road





Main Branch downstream Bay-Midland Co. Line Road






Main Branch between Monroe Road and Letts Road





Main Branch downstream of Monroe Road





Main Branch along Swede Road






Survey Results

- Waldo Drain Branch No. 1
 - Approximately 2 Miles in Length
 - Total fall in Branch No. 1 is 23.5 Ft
 - Average Grade 0.21%
 - 0.5' to 3' of sediment in drain
 - Heavy Obstructions and Sedimentation
 - Areas of severe standing and stagnant water



Branch No. 1 near outlet into Main Branch





Branch No. 1 near Texas Lane





Survey Results

- Waldo Drain Branch No. 2
 - •Approximately 1.4 Miles in Length
 - Total fall in Branch No. 2 is 24 Ft
 - Average Grade 0.33%
 - 0.5' to 3' of sediment in drain
 - Heavy Obstructions and Sedimentation
 - Areas of severe standing and stagnant water




Branch No. 2 near along Letts Road





Branch No. 2 downstream of Waldo Road






- Waldo Drain Branch No. 3
 - •Approximately 1.5 Miles in Length
 - Total fall in Branch No. 3 is 19.5 Ft
 - Average Grade 0.24%
 - 0.5' to 3' of sediment in drain
 - Heavy Sedimentation




Branch No. 3 downstream of Waldo Road





Branch No. 3 along Monroe Road






- Waldo Drain Branch No. 4
 - Approximately 0.4 Mile in Length
 - Total fall in Branch No. 4 is 4.3 Ft
 - Typical Grade 0.28%
 - 0.5' of sediment in majority of drain
 - Areas of standing and stagnant water



Branch No. 4 along Waldo Road





- Waldo Drain Branch No. 5
 - Approximately 0.4 Mile in Length
 - Total fall in Branch No. 5 is 4.3 Ft
 - Average Grade 0.19%
 - 0.5' to 3' of sediment in drain
 - Obstructions and Sedimentation
 - Areas of standing and stagnant water



Branch No. 5 near outlet into Main Branch






- Waldo Drain Branch No. 6
 - Approximately 0.4 Mile in Length
 - Total fall in Branch No. 6 is 4.4 Ft
 - Average Grade is 0.22%
 - 0.5' to 3' of sediment in drain
 - Obstructions and Sedimentation
 - Areas of standing and stagnant water



Branch No. 6 upstream of Monroe Road





- Waldo Drain Branch No. 7
 - Approximately 0.3 Mile in Length
 - Total fall in Branch No. 7 is 1.8 Ft
 - Average Grade is 0.13%
 - 0.5' to 3' of sediment in drain
 - Heavy Obstructions and Sedimentation



Branch No. 7 upstream of Monroe Road





- Waldo Drain Ott Drain Branch
 - •Approximately 1.1 Miles in Length
 - •Total fall in Ott Drain is 19 Ft
 - Average Grade is 0.38%
 - 0.5' to 2' of sediment in drain
 - Obstructions and Sedimentation
 - Areas of standing and stagnant water



Ott Drain along Bay Midland Co. Line Road






- Waldo Drain Bennett Drain Branch
 - Approximately 0.3 Mile in Length
 - •Total fall in Bennett Drain is 16 Ft
 - Typical Grade is 0.75%
 - 0.5' of sediment in majority of drain
 - Obstructions and Sedimentation



Bennett Drain along Monroe Road





- Waldo Drain Beckman Drain Branch
 - •Approximately 1 Mile in Length
 - Total fall in Beckman Drain is 15 Ft
 - Typical Grade 0.34%
 - 0.5' to 3' of sediment in drain
 - Contains two branches (Branch No. 1 and Branch No .2)
 - Obstructions and Sedimentation



Beckman Drain upstream of outlet into Waldo Drain





Beckman Drain along Bay Midland Co. Line Road





Hydrology/Design Flow Capacity

- 10-Year Design Storm
 - 1.6 inches of rainfall in 1 hour
 - •3.3 inches of rainfall in 24 hours



Summary - Open Drain Improvements

- Site Clearing
- Channel Excavation and Channel Cleanout
- Construction of Road Shoulders
- Spoil Leveling and Hauling
- Drain Crossings
- Erosion Control Measures
- Cleanup and Restoration



Site Clearing

- Obstructions and debris will be removed from drain including trees and brush
- Maintenance lane along drain cleared on one side or both sides of drain depending on work scope
- All trees, brush and stumps will be disposed of either by burning, burying, chipping or hauling from site



Channel Excavation and Cleanout

Channel Cleanout

- Select removal of trees and brush
- Removal of sediment from drain bottom
- Spot repair of erosion
- Excavate from one or both sides of drain

Channel Excavation

- Sediment removed from drain bottom
- Reconstruct original bottom width
- •One or both banks sloped to 2 hor. to 1 vert.
- All trees and brush grubbed from banks being sloped
- Excavate from one or both sides of drain



Channel Excavation and Cleanout

- Two-Stage Channel Excavation
 - Construct low flow channel in bottom
 - Construct high flow shelf a few feet above the bottom
 - Both banks sloped to 2 hor. to 1 vert.
 - All trees and brush grubbed from banks being sloped
 - Excavate both sides of drain in most cases

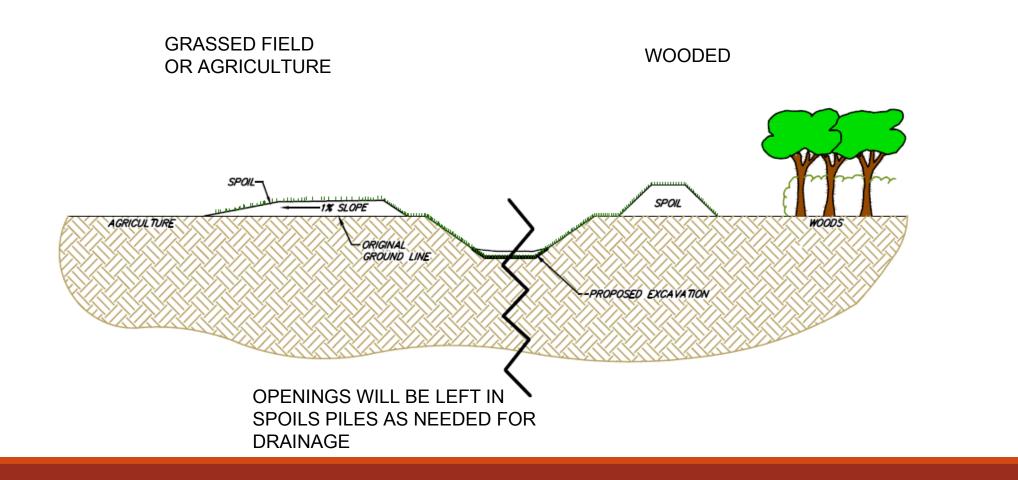


Spoil Leveling and Hauling

- Spoils will be leveled within the drain right of way in agricultural and wooded areas
- Spoils will be hauled in lawn areas
- Openings will be left in spoils to allow for drainage

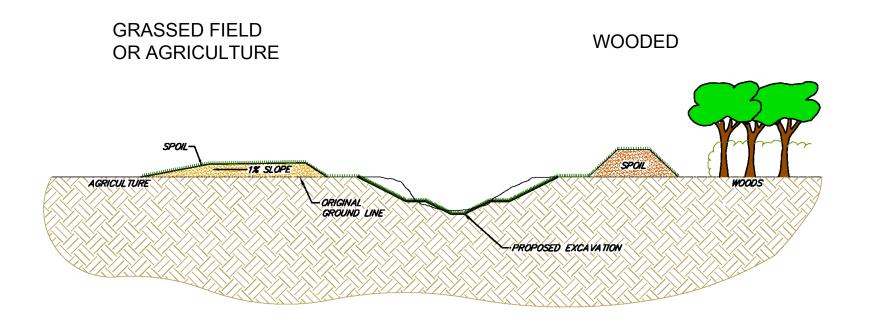


TYPICAL OPEN CHANNEL DETAIL FOR WOOD & AGRICULTURAL AREAS





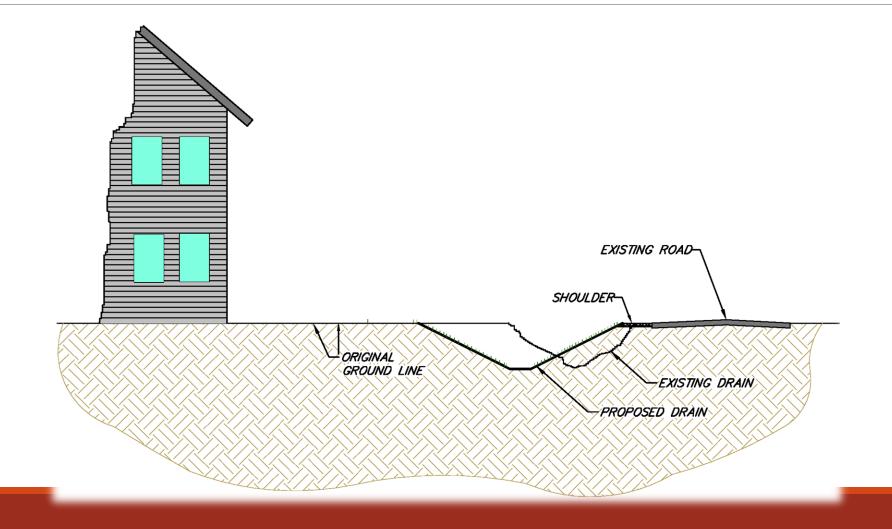
TYPICAL TWO STAGE CHANNEL DETAIL FOR WOOD & AGRICULTURAL AREAS



OPENINGS WILL BE LEFT IN SPOILS PILES AS NEEDED FOR DRAINAGE SPOILS WILL BE HAULED AWAY IN MANICURED LAWN AREAS

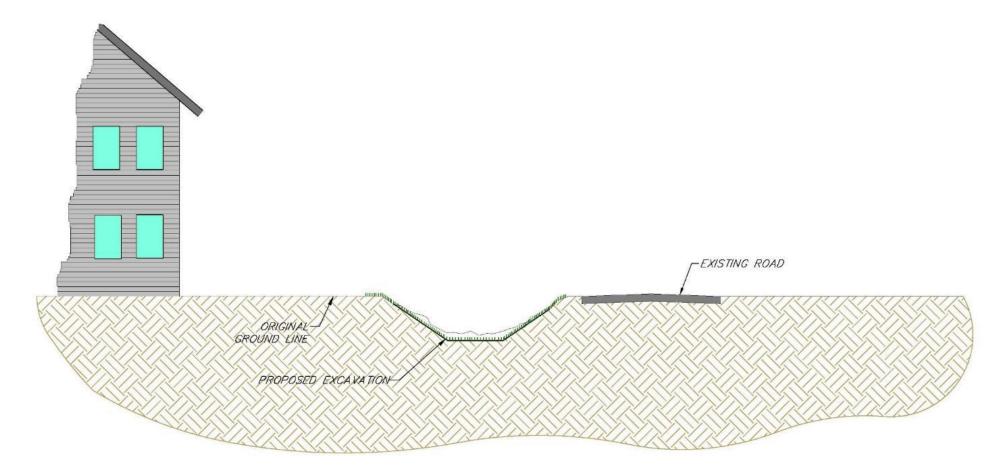


TYPICAL OPEN CHANNEL DETAIL FOR ROAD/LAWN AREAS WITH SHOULDER WORK

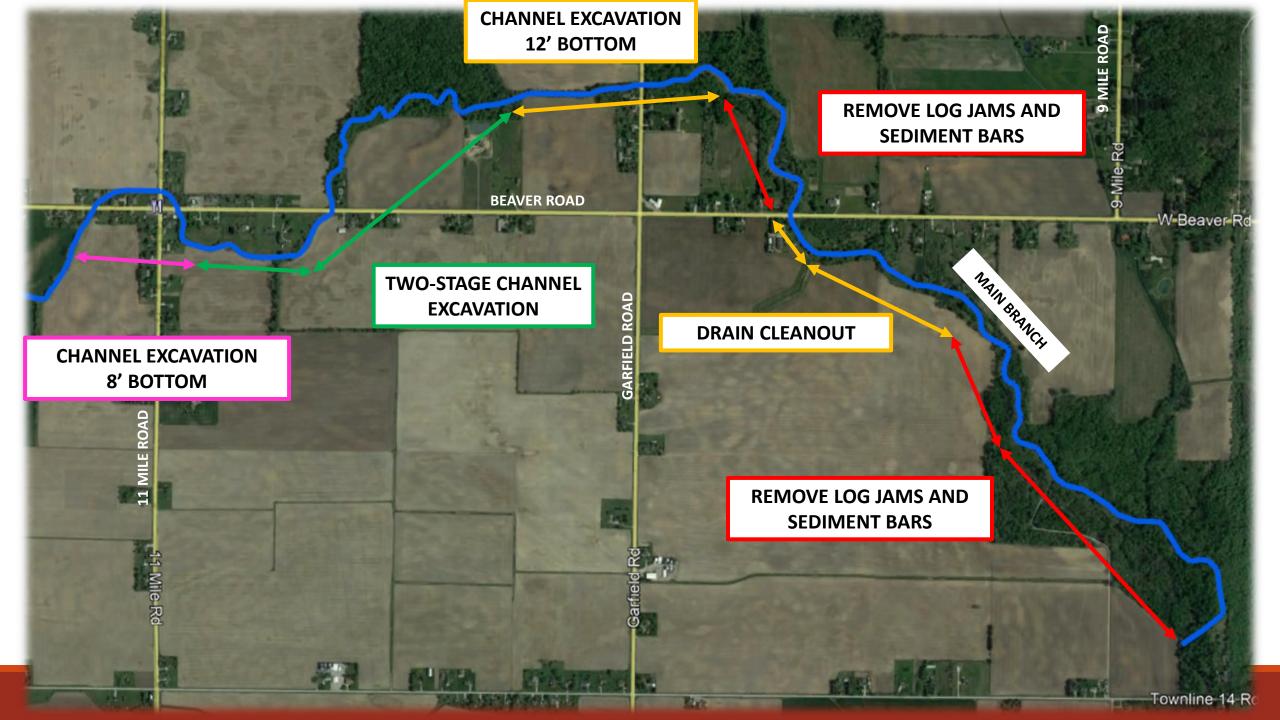


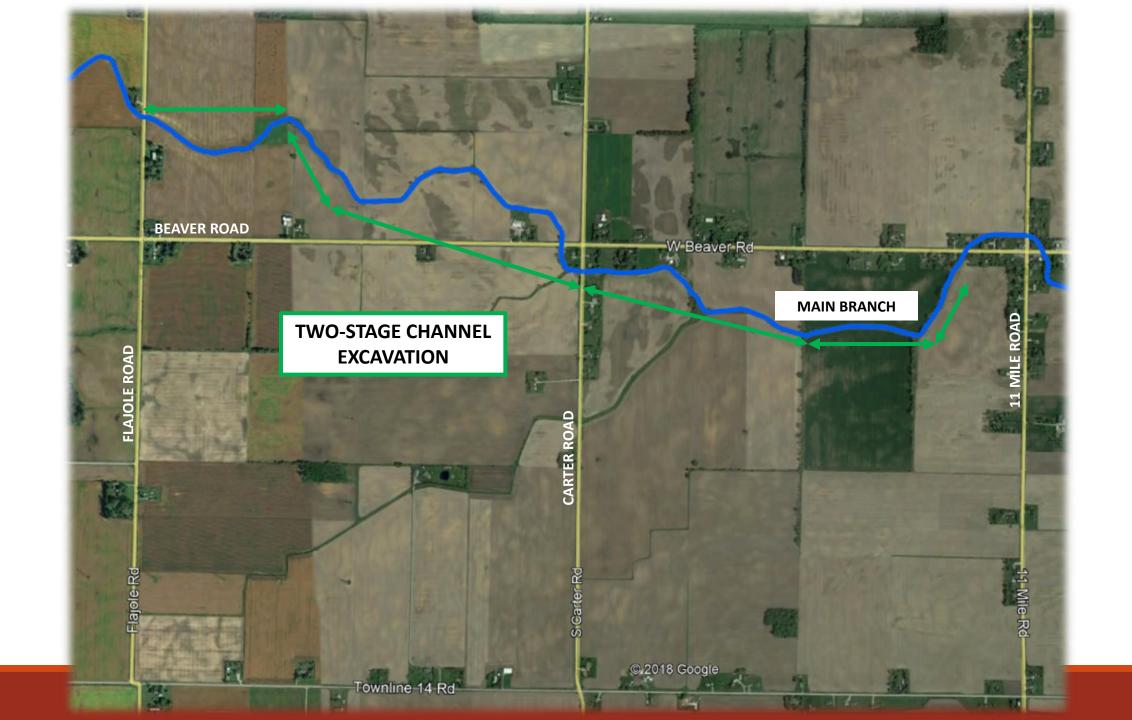


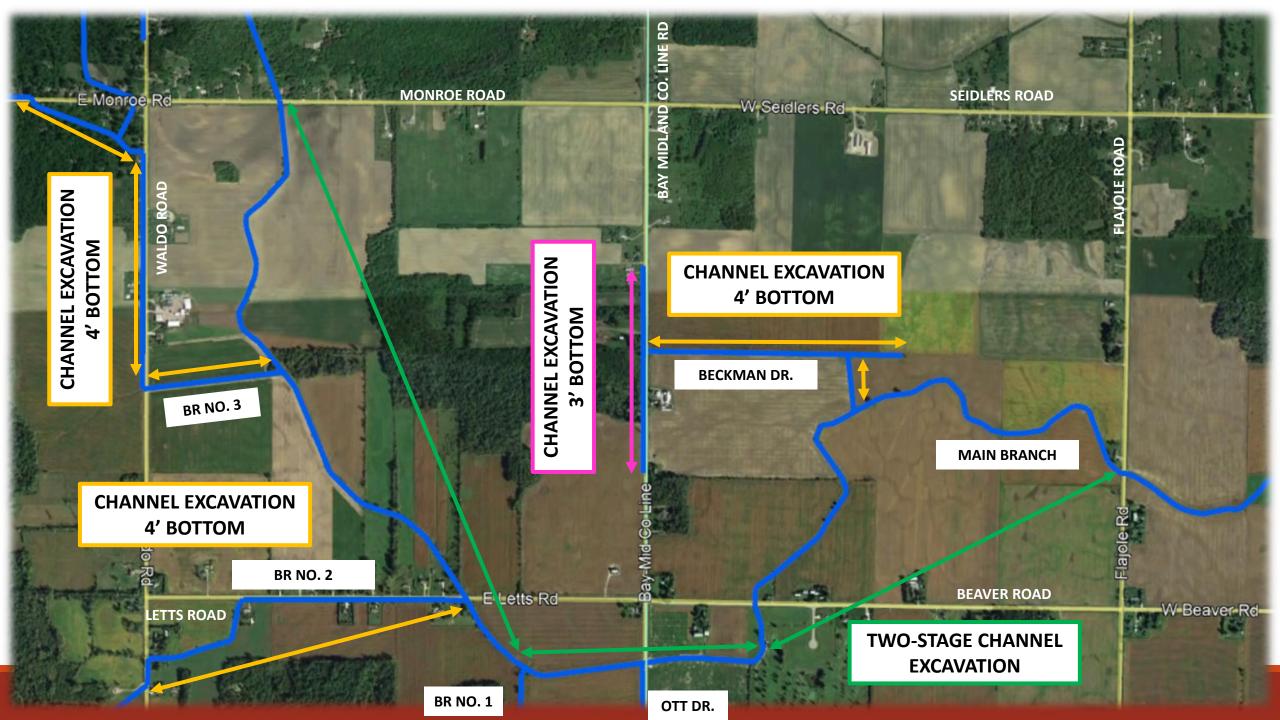
TYPICAL OPEN CHANNEL DETAIL FOR ROAD/LAWN AREAS WITHOUT SHOULDER WORK

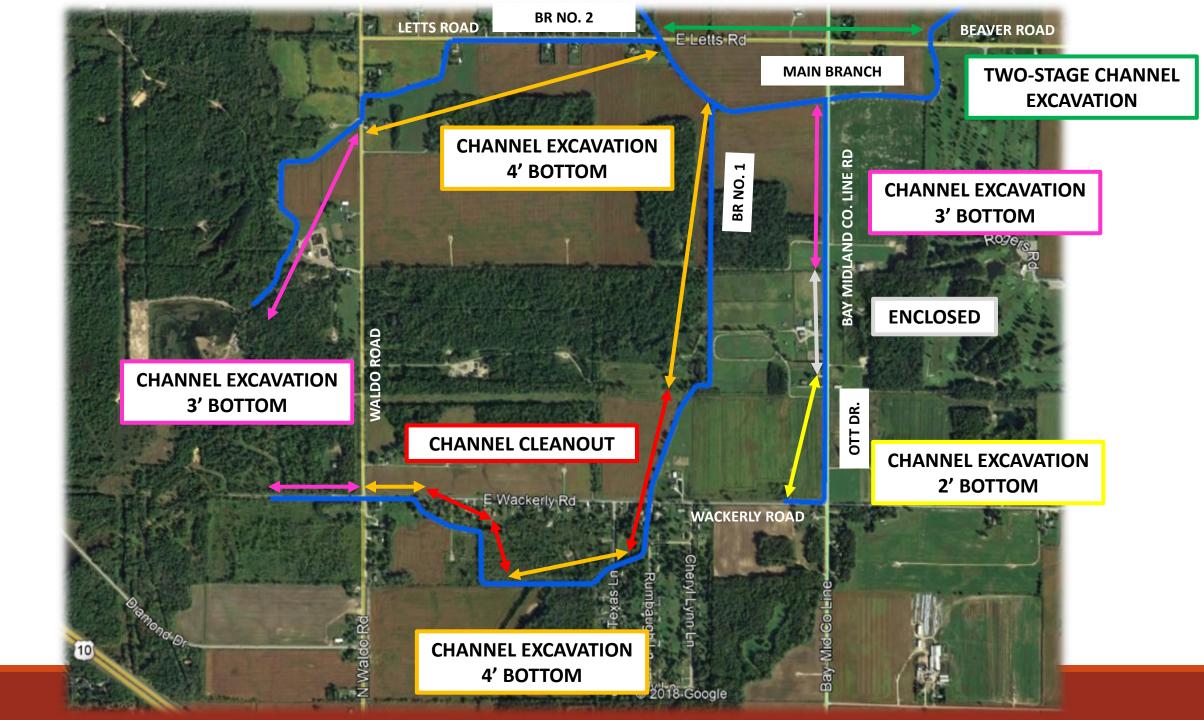


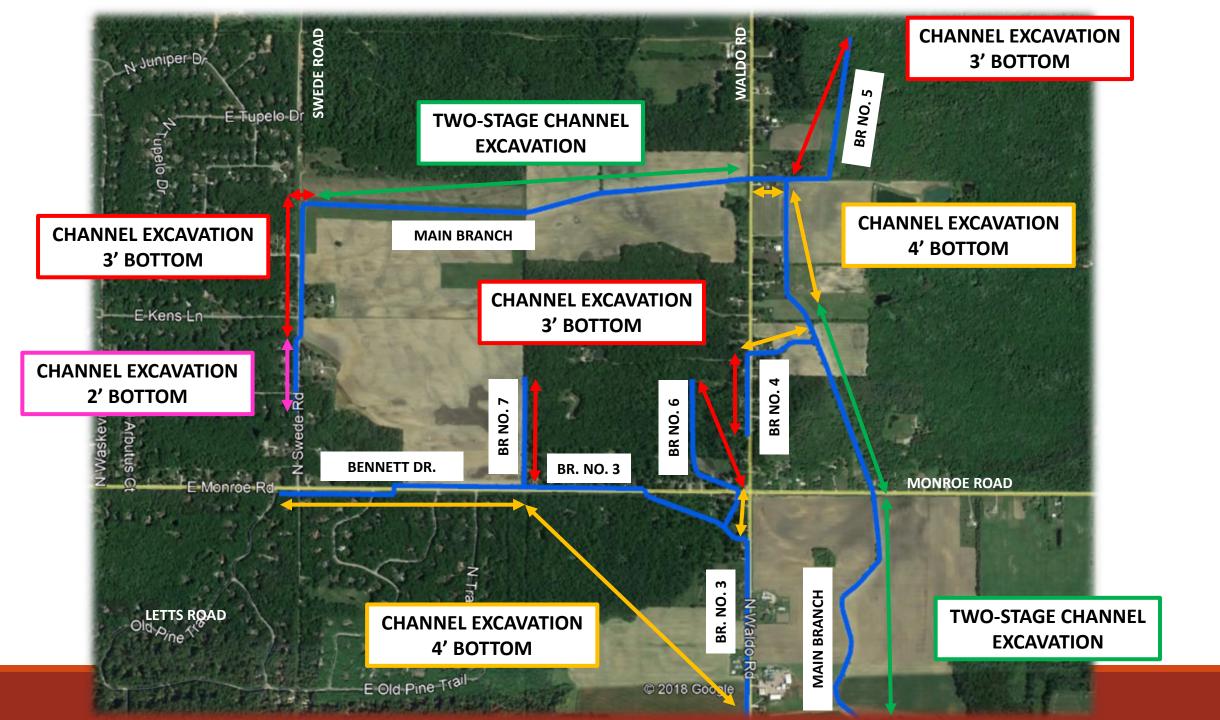












Survey and Inspection of Drain Crossings

- Measured length, elevation and size of drain crossing
 Culverts and bridges
- Assessed condition of crossings and headwalls
- 130 existing crossings
- 104 crossings determined to be inadequate
 - •Undersized hydraulically waterway opening is too small
 - Poor structural condition
 - Improper elevation set too high in relation to drain flow line



Drain Crossings

- Culvert and bridge design criteria
 - •0.5 ft. of head loss for design storm
 - Minimum of 1.5 ft. of cover on drive culverts
 - Minimum of 2 ft. of cover on road culverts
 - Farm crossings 24 ft. drive width
 - Drive crossings 20 ft. drive width
 - Private Culverts
 - Corrugated Metal Pipe Arches for Large Crossings
 - Polypropylene Pipe for smaller crossings
 - Drive surface to be replaced in-kind
 - County roads meet county standards



Drain Crossing Summary

- Total of 130 existing drain crossings
 - 102 Private crossings
 - Driveway crossings
 - Farm crossings
 - Yard Enclosures
 - Footbridge crossings
 - •28 Road crossings



Drain Crossings

- The following slides are a general listing of the work being completed at each of the existing crossings.
- If you want to see details on your individual crossing such as size, length, or material please speak to us at the end of the meeting.



- Cleanout Existing
 - No. 1 Bruzewski, J. & K.
 - No. 2 Beaver Road
 - No. 3 Garfield Road
 - No. 4 Buechler, L. & D.
 - No. 5 Beaver Road
 - No. 6 Beaver Road
 - No. 7 Eleven Mile Road (Possibly Being Replaced)
 - No. 8 Beaver Road
 - •No. 9 Berg, R. & C.



- Cleanout Existing
 - •No. 11 Tomke, J.
 - No. 12 Carter Road
 - No. 15 Waskevich, J. & M.
 - No. 16 Flajole Road
 - •No. 18 Zondlak, E. & J.
 - No. 19 Beaver Road
 - No. 20 Bay Midland County Line Road
 - No. 21 Letts Road
 - •No. 22 Nagley, G. & A.



- Cleanout Existing
 No. 44 Draves, Todd & Mary
 No. 45 Archbold, Jeremy & Mandy
 No. 46 Rooney, Robbi
- Replace with New
 - No. 13 Beaver Road
 - ■No. 14 Koch, L. & K.
 - No. 17 Filcek, M.
 - No. 23 Waskevich, C.
 - ■No. 24 Begin, L.



- Replace with New
 - ■No. 25 Begin, L.
 - No. 26 Matthews, K.
 - No. 27 Gerstacker, E.
 - No. 28 Servinski, B.
 - No. 29 Monroe Road
 - •No. 30 Mieske, C.
 - •No. 31 Craig, R. & D.
 - •No. 33 Waskevich, J. & M.
 - •No. 34 Waskevich, J. & M.



- Replace with New
 No. 35 Waskewich
 - •No. 35 Waskevich, J. & M.
 - No. 36 Waldo Road
 - •No. 37 Mieske, S. & M.
 - No. 38 Mieske, S. & M.
 - •No. 39 Steger, E.
 - •No. 40 Steger, E.
 - •No. 41 Steger, E.
 - •No. 42 Steger, E.
 - No. 43 Swede Road



- Replace with New
 No. 47 E. Johns Lane
 No. 48 Cobaugh, Conrad & Susan
- Remove OnlyNo. 10 Berg, R. & C.
- New Footbridge
 - •No. 32 Waskevich, J. & M.



- Cleanout Existing
 No. 52 Wackerly Road
 No. 54 N. Texas Lane
 No. 60 City of Midland
- Replace with New
 - No. 49 Gerstacker, S.
 - ■No. 50 Hall, J.
 - •No. 51 Wolf, J. & A.
 - No. 53 Williamson, R.



Replace with New
No. 55 – Evans, S. & L.
No. 56 – Davis, Glen
No. 57 – Mazanec, J.
No. 58 – Rytlewski, H.
No. 59 – Waldo Road



- Replace with New ■No. 61 – Martin, W. & J. ■No. 62 – Gardner, M. & C. ■No. 63 – Hall, L. No. 64 – Zondlak, H. No. 65 – Spittka, F. No. 67 – Waldo Road No. 68 – Sahasa Realty No. 69 – Hoenicke, K
 - No. 70 Hoenicke, M. & G.



- Remove Only
 - No. 66 Anderson, D. & Mcgillen, S.



- Replace with New
 - No. 71 Waldo Road
 - No. 72 Gerstacker, E.
 - No. 73 Gerstacker, S.
 - No. 74 Berger, L. Jr. & B.
 - No. 75 Gerstacker, C.
 - No. 76 Gerstacker, E.
 - No. 77 Gerstacker, E. & Servinski, B.
 - •No. 78 Gould, C. & M.
 - •No. 79 Sweet, R.



- Replace with New No. 80 – Shauger, P. No. 81 – Hitchcock, K. ■No. 82 – Smith, P. ■No. 83 – Swaney, J. & A. No. 84 – Monroe Road ■No. 85 – Dargie, T. ■No. 86 – Eddy, D. ■No. 87 – Cochran, S. & M.
 - •No. 88 Roberts, T.



- Replace with New
 - No. 89 Caldwell, E.
 - •No. 90 Dehn, C. & P.
 - No. 91 Vanmeter, S.
 - ■No. 92 Box, B. & A.
 - No. 93 Lawandowski, H.
 - No. 94 Habscheid, J. & M.



- Cleanout Existing
 No. 96 Metcalf, K. & M
 No. 97 Waldo Road
- Replace with New
 - No. 95 Mieske, C.
 - No. 98 Keefer, Casey R. & Lisa D.
 - No. 99 Parsons, Shirley
 - No. 100 Duley, Jarod
 - No. 101 Weckesser, Justin & Renee



- Replace with New
 - No. 102 Dumont, David A. Et Ux
 - No. 103 Dumont, David Marilyn
 - No. 104 Pfund, Edward J.



- Cleanout Existing
 No. 106 Drummond, J. & S.
- Replace with New
 No. 105 Phillips, F.
 No. 107 Drummond, J. & S.



- Replace with New
 No. 108 Monroe Road
 No. 109 Pnacek, P.
 No. 110 Ellis, B. & M.
 - •No. 111 Weckesser, J. & R.



Drain Crossings – Ott Drain

- Cleanout Existing
 - No. 115 Hall, Jay Et Ux & Sczepanski

Replace with New

- No. 112 Gerstacker, S.
- No. 113 Gerstacker, S.
- No. 114 Gerstacker, S.
- No. 116 Sczepanski, D.
- No. 117 Sczepanski, D.
- •No. 118 Mieske, M.
- •No. 119 Mieske, M.



Drain Crossings – Bennett Drain

- Replace with New
 - No. 120 Monroe Road
 - No. 121 Deer Valley Road
 - No. 122 Owen, J. & C.
 - •No. 123 Pangburn, T. & V.



Drain Crossings – Beckman Drain

- Cleanout Existing
 - No. 125 Bay Midland Line Road
- Replace with New
 - •No. 124 Meyers, R.
 - No. 126 Zondlak, H.
 - No. 127 Lemieux, C. Living Trust



Drain Crossings – Beckman Drain Br. 2

- Cleanout ExistingNo. 130 Lund, J. Et Ux
- Replace with New
 No. 128 Miller, J. Jr.
 No. 129 Miller, J. Jr.



Erosion Control

- Vegetation re-establishment
 - Seed drain banks
- Bank erosion prevention
 - Riprap or grassed spillways
 - Riprap placed where high concentration of runoff
 - Riprap or erosion fabric placed at erosion prone areas
- Field tile outlets repaired with splash pads



Cleanup and Restoration

- Disturbed areas will be seeded
- All debris and spoils will be disposed of
- All disturbed lawn areas will be landscape graded and seeded with a minimum of 4" of in-kind topsoil
- Drain must be stabilized prior to final inspection



Planning Level Cost Estimate

- Channel improvements/maintenance to approximately 20 miles of drain
- Replacement of undersized, structurally deficient, and off grade crossings
- Estimated Cost: \$5.5 Million



Planning Level Cost Estimate

- Cost Estimate Includes:
 - Construction Costs
 - 10-15% Contingencies
 - Inspection, Survey, & Design
 - Bond and Interest
 - Easements (if necessary)
 - Permitting (if necessary)
 - Construction Administration
 - Utility Coordination
 - Legal

Actual project cost will be based on contractor's bid



Distribution of Costs

Spread onto Assessment District

 Individual assessments will vary based on benefits and acreage as determined by each county's individual drain commissioner

Assessments will be provided at Day of Review

Costs can be financed over multiple years



Next Steps, If Determined Necessary

- •Final engineering and project scoping: July August 2019
- Coordination and permitting with impacted utilities and governmental agencies: July 2019
 - MDEQ, Townships, Road Comm., Power, Gas, Phone, Cable
- Bid letting phase: December 2019
- Day of Review of Drainage District Boundary: September 2019
- Day of Review of Apportionments: January 2020
- Project financing and bonding: January February 2020
- Proceed with construction: February 2020



Next Steps, If Determined Not Necessary

- No further action on current petition
- •Subsequent petitions may be filed
- •Cost incurred to date will be assessed



Public Testimony

•Fill out speaker cards

State name and relation to proposed project

- Limit comment to 3 minutes
- Be specific, focus on necessity questions
- Leave copy of materials, if any, with Board



Board Deliberation and Necessity Decision

 Decide if it is necessary to move forward with a project on the Waldo Intercounty Drain



Appeal

Any person feeling aggrieved by the determination of necessity or no necessity for the project may institute an action in County Circuit Court within **10 days** after the determination by the Board.

